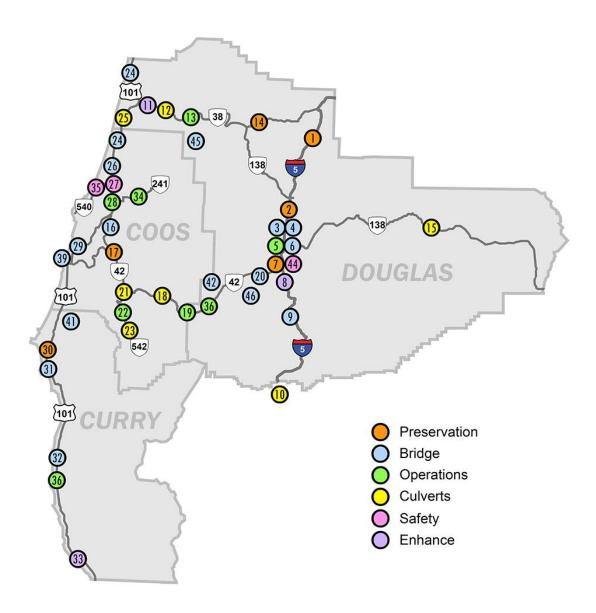
All 46 projects include name, location (milepoint and county), description, work type, total cost, applicant and key number. All cost figures are preliminary estimates. Some projects that span multiple highways or locations may not appear on the map below.



# **Interstate 5 (Pacific Highway)**

- **1.** I-5: Elkhead to Rice Hill (NB Lanes) Location: MP 147.78 to 154.88 (Douglas County). Description: Design shelf ready project to grind and pave northbound lanes with asphalt. Work Type: Preservation. Total Cost: \$300,000. Applicant: ODOT. Key # 20105.
- **2.** I-5: Sutherlin to Garden Valley Blvd. Location: MP 125.00 to 136.50 (Douglas County). Description: Grind and pave travel lanes, remove concrete at abandoned Weigh-in-Motion site in the southbound lanes at MP 130.62, upgrade culverts in poor or critical condition. Work type: Operations, Preservation. Total cost: \$21,228,000. Applicant: ODOT. Key # 20588.
- **3.** I-5: North Umpqua River & CORP (Winchester) Bridge Location: MP 128.76 (Douglas County). Description: Remove rust, repair cracks and replace rivets and bolts as needed; paint the steel trusses. Work type: Bridge. Total cost: \$9,359,000. Applicant: ODOT. Key # 20464.

- **4.** I-5: North Umpqua River & CORP (Winchester SB) Bridge Repair Location: MP 128.76 (Douglas County). Description: Replace clip angles due to cracking. Work type: Bridge. Total cost: \$2,400,000. Applicant: ODOT. Key #19657.
- **5.** I-5: Exit 124 Signal Upgrades & Bellows Street Realignment Location: MP 124.00 (Douglas County). Description: Replace signal poles and hardware at the northbound and southbound ramp terminals, add turn lanes and realign Bellows Street and the southbound off-ramp. Work Type: Operations. Total cost: \$1,810,000. Applicant: ODOT. Key # 20148.
- **6.** I-5: South Umpqua River (Vets) Bridge Repairs Location: MP 124.47 (Douglas County). Description: Provides seismic retrofit, resurfaces deck, paints steel truss, repairs joints, bearings and other areas to Bridge #07404. Work Type: Bridge. Total cost: \$13,442,000. Applicant: ODOT. Key # 18585.
- **7.** I-5: Garden Valley Blvd. to Roberts Creek Location: MP 117.70 to 125.40 (Douglas County). Description: Design shelf ready plans to remove existing pavement and replace with new asphalt. Work type: Preservation. Total cost: \$700,000. Applicant: ODOT. Key # 20106.
- **8.** I-5: Roberts Mountain to South Umpqua River Paving & Climbing Lanes *Location:* MP 112.57 to 117.74 (Douglas County). Description: Grind/inlay paving and construction of southbound climbing lane. *Work type:* Modernization, preservation, interstate maintenance. *Total cost:* \$20,227,016. *Applicant:* ODOT. *Key #* 18967.
- **9.** I-5: South Umpqua River (Fords) & Yokum Road Bridges Location: MP 101.32 (Douglas County). Description: Repair the deck expansion joints, repair and overlay the deck. Work type: Bridge. Total cost: \$2,802,000. Applicant: ODOT. Key # 20101.
- **10.** I-5: Small Culvert Upgrades Location: MP 40.00 to 168.00 (Douglas County). Description: Repair or replace culverts in poor or critical condition based on current condition assessment. Work type: Culverts. Total cost: \$1,386,000. Applicant: ODOT. Key # 20159.

### **Oregon 38 (Umpqua Highway)**


- **11.** OR 38: U.S. 101 to Dean Creek Paving & Pedestrian Improvements *Location:* MP 0.00 to 5.90 (Douglas County). *Description:* grind/inlay, pedestrian improvements, signal upgrades, road diet and other safety improvements. *Work type:* Bike-Ped, Enhance, Modernization. Operations, Preservation, Safety. *Total cost:* \$7,162,000. *Applicant:* ODOT. *Key #* 18869.
- **12.** OR 38: Hoagland Creek and Unnamed Creek Culverts Location: MP 7.52 to 8.79 (Douglas County). Description: Two large culvert replacements. Work type: Culverts. Fish passage. Total cost: \$2,630,000. Applicant: ODOT. Key # 19810.
- **13.** OR 38: Scottsburg Bridge East Approach Realignment -- Location: MP 16.70 (Douglas County). Description: horizontal curve adjustment, realignment of bridge rail, construction of retaining wall on Bridge #01318. Work type: Operations. Total cost: \$2,500,000. Applicant: ODOT. Key # 18901.
- **14.** OR 38: Sawyer Rapids to I-5 Chip Seal Location: MP 26.60 to 56.87 (Douglas County). Description: Chip seal project. Work type: Preservation. Total cost: \$1,435,278. Applicant: ODOT. Key # 19795.

## **Oregon 138E (North Umpqua Highway)**

**15.** OR 138E: Dog Creek Culvert – Location: MP 45.25 (Douglas County). Description: Install spiral liner in existing culvert. Work type: Culverts. Total cost: \$283,000. Applicant: ODOT. Key # 20154.

# **Oregon 42 (Coos Bay to Roseburg Highway)**

- **16.** OR **42**: Bridge over U.S.101 Location: MP 0.05 (Coos County). Description: Replace bridge on same general alignment. Work type: Bridge. Total cost: \$3,166,000. Applicant: ODOT. Key # 20467.
- **17.** OR 42: Cedar Point Road to Finley Loop (Coquille) *Location:* MP 9.68 to 15.20 (Coos County). *Description:* Grind out the existing pavement and replace with new asphalt. Replace ADA ramps, reconstruct the roadway at mile point 10.10 to improve drainage, level the pavement at the bridge approaches between mile point 10.40 and 10.70, and upgrade culverts. *Work type:* Operations, Preservation. *Total cost:* \$9,757,567. *Applicant:* ODOT. *Key #* 20147.




- **18.** OR **42**: Frenchie Creek Culvert *Location:* MP 35.57 (Coos County). *Description:* Design work to prepare for replacement of a culvert on Hwy 42. *Work Type:* Culverts. *Total cost:* \$269,000. *Applicant:* ODOT. *Key #* 20132.
- **19.** OR 42: County Line Slide Retaining Wall Location: MP 44.50 to 44.90 (Douglas County). Description: Construct a retaining wall to stabilize the slide area above the highway, and complete 2.5" grind/inlay paving between mile point 44.50 and 45.90. Work type: Operations, emergency relief. Total cost: \$5,155,001. Applicant: ODOT. Key # 19938.
- **20.** OR 42: Lower Lookingglass Creek Bridge Repair Location: MP 72.50 (Douglas County). Description: Bridge rail retrofit and deck overlay. Work type: Bridge. Total cost: \$439,000. Applicant: ODOT. Key # 18586.

#### **Oregon 542 (Powers Highway)**

- **21.** OR 542: Rhoda Creek Culvert Replacement *Location*: MP 1.87 (Coos County). *Description:* Replace existing culvert with 17-foot pipe. *Work type:* Culverts, Fish passage. *Total Cost:* \$1,696,418. *Applicant:* ODOT. *Key #* 18260.
- **22.** OR 542: Powers to Agness Highway: Burma Slide Section Location: MP 4.40 to 8.40 (Coos County). Description: Slide stabilization. Work type: Modernization, Operations. Total cost: \$19,139,750. Applicant: Other. Key # 13933.
- **23.** OR 542: Long Tom Creek Culvert Location: MP 12.04 (Coos County). Description: Design and property acquisition in preparation to replace the culvert with a bridge; the project will also address the large head cut at the culvert. Work type: Culverts. Total cost: \$281,000. Applicant: ODOT. Key # 20134.

### **U.S. 101 (Oregon Coast Highway)**

- **24.** U.S. 101: Tahkenitch Creek & Tenmile Creek Bridges Location: MP 202.70 (Douglas County) and 223.20 (Coos County). Description: Design shelf ready plans for bridge rail on Tahkenitch Creek and Tenmile Creek Bridges, patch concrete girders on Tahkenitch Creek Bridge. Work type: Bridge. Total cost: \$303,000. Applicant: ODOT. Key # 20097.
- **25.** U.S. 101: Culvert & Fish Passage Upgrades, Phase 2 Location: MP 210.00 to 243.90 (Coos County). Description: Replace approximately 12 culverts and repair approximately 30 small culverts. Work type: Culverts, Fish passage. Total cost: \$1,510,000. Applicant: ODOT. Key #19739.
- **26.** U.S. 101: McCullough Bridge (Coos Bay) Painting Location: MP 233.48 to 234.50 (Coos County). Description: Paints bridge. Work type: Bridge. Total cost: \$30,811,000. Applicant: ODOT. Key #18914.
- **27.** U.S. 101: Johnson Ave. Intersections (Coos Bay) *Location:* MP 238.92 (Coos County). *Description:* Improve signal phasing and coordination at the two U.S. 101/Johnson Avenue intersections. *Work type:* Safety. *Total cost:* \$1,195,000. *Applicant:* ODOT. *Key #* 20246.
- **28.** U.S. 101: Bay Area Sidewalks/Flanagan Road Signal *Location:* MP 239.35 to 240.10 (Coos County). *Description:* Upgrade existing sidewalk, replace signal poles and hardware at Flanagan Road, upgrade illumination. *Work type:* Bike-Ped, Operations. *Total cost:* \$2,024,600. *Applicant:* ODOT. *Key #* 19243.
- **29.** U.S. 101: Coquille River (Bullards) Bridge Location: MP 259.58 (Coos County). Description: Bridge rail replacement. Work type. Bridge. Total cost: \$1,609,000. Applicant: ODOT. Key #19975.
- **30.** U.S.101: Sixes to Port Orford Paving Location: MP 295.00 to 301.45 (Curry County). Description: Resurface travel lanes, replace rail on two bridges, upgrade ADA Ramps. Work type: Bridge, Preservation. Total cost: \$3,381,000. Applicant: ODOT. Key # 18870.
- **31.** U.S. 101: Garrison Slough Bridge *Location:* MP 299.96 to 300.05 (Curry County). Description: Apply cathodic protection treatment for corrosion control. Work type: Bridge. Total cost: \$2,238,000. Applicant: ODOT. Key # 20468.
- **32.** U.S. 101: Rogue River Bridge (Gold Beach) Location: MP 327.51 to 327.88 (Curry County). Description: Repair, strengthen and overlay the deck. Work type: Bridge. Total cost: \$3,590,000. Applicant: ODOT. Key # 20466.
- **33.** U.S. 101: Parkview Drive to Easy Street Sidewalks (Brookings) Location: MP 355.86 to 356.30 (Curry County). Description: Construct a 6' bike lane and 6' sidewalk along the east side of U.S. 101. Work type: Modernization, Safety. Total cost: \$1,796,000. Applicant: City of Brookings. Key # 20261.



## **Oregon 241 (Coos River Highway)**

**34.** OR 241: Coos River Highway Culverts – Location: MP 3.20 to 6.31 (Coos County). Description: Replace culverts and tidegates. Work type: Operations. Total cost: \$2,521,000. Applicant: ODOT. Key # 20150.

### Oregon 540 (Cape Arago Highway)

**35.** OR 540: Broadway at Newmark Realignment (North Bend) – Location: MP 1.70 (Coos County). Description: Upgrade signal poles and hardware, convert the 4-Lane roadway to 3-lane roadway with center turn lane, install bike lanes. Work type: Safety. Total cost: \$2,357,000. Applicant: ODOT. Key # 20219.

#### **Multiple highways**

- **36.** OR 42 at MP 50/U.S. 101 at Anderson Rock *Locations*: OR 42 at MP 50.00 (Douglas County) and U.S. 101 at MP 334.30 (Curry County). *Description*: Design and property acquisition in preparation for the installation of rock fall screening and safety barrier. *Work type*: Operations. *Total cost*: \$137,001. *Applicant*: ODOT. *Key* # 20131.
- **37.** U.S. 101/OR 38: Hazard Warning Sign Upgrades *Location:* Various highways in Coos, Curry and Douglas County. *Description:* Replace existing hazard warning system with LED-based variable message (VMS) system (VMS). *Work type:* Operations. *Total cost:* \$2,622,227. *Applicant:* ODOT. *Key* #20153. (Not shown on map.)
- **38.** Region 3 FLAP Match Bucket *Location:* Various highways. *Description:* Funding bucket for match requirements on Federal Lands Access Program (FLAP) project K13933. *Work type:* Operations, modernization. *Total cost:* \$981,847. *Applicant:* ODOT. *Key #* 19593. (Not shown on map.)

### **Local projects**

- **39.** Riverside Drive: Ferry Creek Bridge (Bandon) Location: MP 0.01 (Coos County). Description: Replace current bridge with a new single span pre-stressed concrete structure that meets the current standards on abutments behind existing abutments. Work type: Bridge. Total cost: \$3,024,276. Applicant: City of Bandon. Key # 20369.
- **40.** Curry County Transit Vehicle Replacement Location: Curry County. Description: Purchase replacement vehicles (two buses and one van). Work type: Transit. Total cost: \$312,047. Applicant: Curry County. Key # 20172. (Not shown on map.)
- **41.** Floras Creek Road Bridge Location: MP 8.90 (Curry County). Description: Replace current bridge east of Langlois with new single-span bridge on new alignment. Work type: Bridge. Total cost: \$2,389,728. Applicant: Curry County. Key # 20370.
- **42.** Dancer Road: Dancer Creek Bridge Location: MP 0.07 (Douglas County). Description: Replace current four-span timber bridge north of Camas Valley with a new concrete bridge with fewer spans on the same alignment. Work type: Bridge. Total cost: \$2,846,340. Applicant: Douglas County. Key # 20368.
- **43.** Douglas County Warning Sign Upgrades Location: Various Douglas County roads. Description: Install curve signs, chevrons and flashing beacon on North Bank Road; install curve signs and chevrons on Glenbrook Loop, Riddle Bypass Road, Sixth Avenue, Tiller-Trail Highway and Garden Valley Road. Work type: Safety. Total cost: \$398,000. Applicant: Douglas County. Key # 20248. (Not shown on map.)
- **44.** Roseburg Pedestrian Upgrades *Location:* Various locations in Roseburg (Douglas County). *Description:* Install rapid flasher on Stephens Street at Roseland; countdown pedestrian signals on Stephens Street at Edenbower, Newton Creek and Stewart Parkway; and on Harvard Avenue at Stewart Parkway, Keady Court, Centennial Drive and Umpqua Street. *Work type:* Safety. *Total cost:* \$502,000. *Applicant:* City of Roseburg. *Key* # 20250.
- **45.** Soup Creek Road: Soup Creek Bridge Location: MP 1.15 (Douglas County). Description: Replace existing timber bridge near Loon Lake with a pre-cast concrete bridge. Work type: Bridge. Total cost: \$827,237. Applicant: Douglas County. Key #20365.
- **46.** Upper Olalla Road: Berry Creek Bridge Location: MP 7.39 (Douglas County). Description: Replace current bridge, located about 10 miles southwest of Winston, with a new single-span bridge on the same alignment. Work type: Bridge. Total cost: \$3,094,043. Applicant: Douglas County. Key # 20358.