Water Quality Program

Lower Willamette Cold Water Refuge Report: Stakeholder Presentation

January 31, 2020 Portland, Oregon

DEQ Department of Environmental Quality

James McConaghie and Debra Sturdevant | Oregon Department of Environmental Quality

Agenda

Time	Торіс
2:00 pm	Welcome & Introductions
2:10 pm	Meeting Agenda and Objectives
2:15 pm	History and Background
2:30 pm	Overview of the CWR Study
3:20 pm	Implementation & Next Steps
3:35 pm	Q & A



Background and Context

- Temperature standards for the lower Willamette
- Lower Willamette temperature listing & TMDL
- NOAA's 2015 Biological Opinion
- RPA Implement the cold water refuge narrative



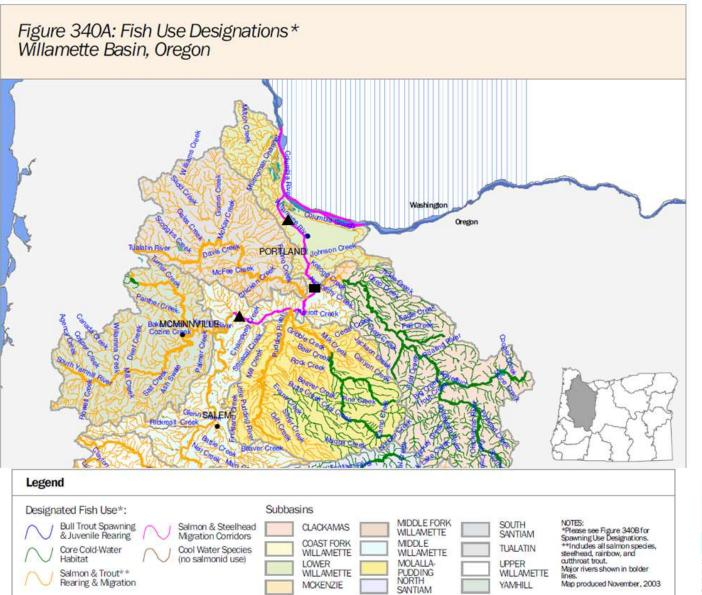
Temperature Standards for the Lower Willamette Migration Corridor

"Migration Corridor"

- Designated "Salmon and Steelhead Migration Corridor"
- River Mile 0 50.8 (km 88.2)
- Kelley Point -> Newberg Pool

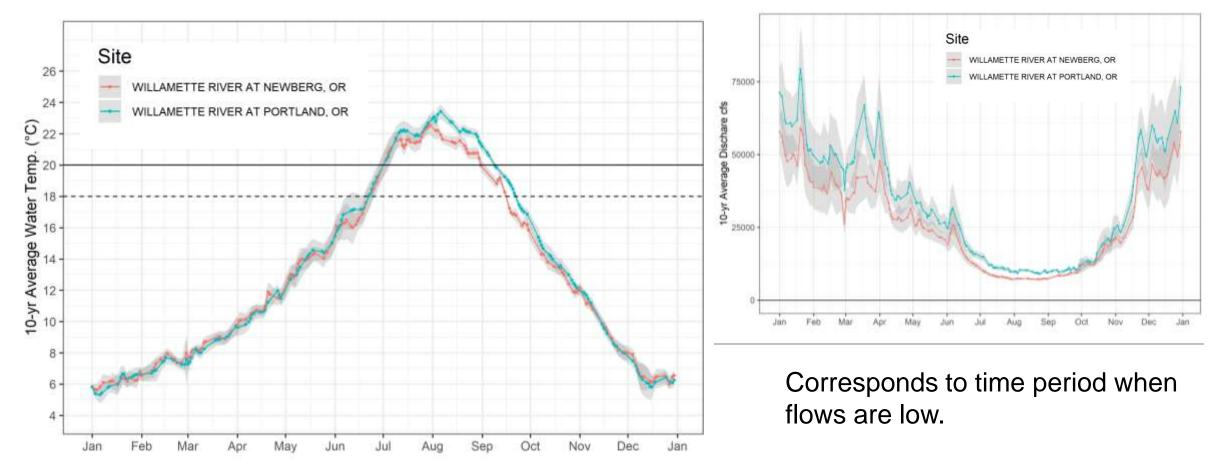
Water Quality Standard

• 20°C as a 7-day average daily max





Current Conditions in the Migration Corridor



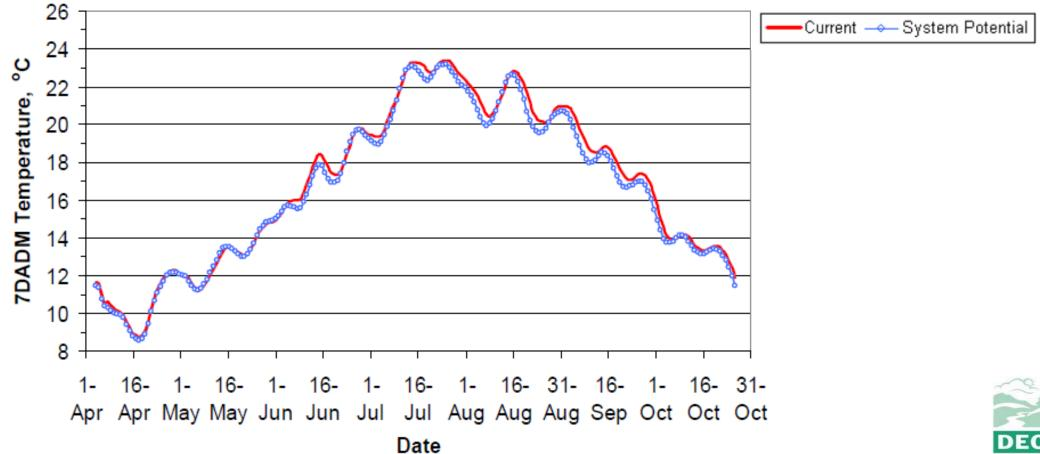
7-day average of the daily maximum criterion of 20°C exceeded *on average* from July 5 to September 11.



2006 Willamette Basin TMDL

3

Willamette River Mile 24.8 downstream of Clackamas River





A two-part criteria for migration corridors

- 1. Numeric criterion 20°C as a 7-day average daily max (7-dadm)
- 2. Cold Water Refuge narrative criterion

OAR 340-041-0028

(4)(d)In addition, these water bodies must have cold water refugia that are sufficiently distributed so as to allow salmon and steelhead migration without significant adverse effects from higher water temperatures elsewhere in the water body.

OAR 340-041-0002

(10) "Cold Water Refugia" means those portions of a water body where, or times during the day when, the water temperature is at least 2 degrees Celsius colder than the daily maximum temperature of the adjacent well-mixed low of the water body.



NOAA's 2015 Biological Opinion

- Jeopardy conclusion for Migration Corridor criteria
 - Concerns that CWR narrative has not been implemented
- Willamette ESUs
 - Upper Willamette River Spring Chinook
 - Upper Willamette River Winter Steelhead
 - Lower Columbia River Spring Chinook
 - Lower Columbia Winter Steelhead



The purpose of the CWR plan is to adequately interpret Oregon's "cold water refugia" narrative criterion to allow for implementation of the criterion through DEQ's Clean Water Act authorities.

- 1. Characterize the current spatial and temporal distribution of CWR
- 2. Characterize the current use of CWR by salmon and steelhead (4 ESUs) migrating through the corridor reach of the Willamette River
- 3. Assess whether the current spatial and temporal extent of CWR present is sufficient to meet the CWR narrative criterion
- 4. If DEQ concludes that the CWR criterion is not being met, characterize, to the maximum extent possible, the extent of additional CWR needed to attain the criterion
- 5. Identify and prioritize actions to protect, enhance, or restore CWR.
- 6. Identify scientific uncertainties and any additional research needed to fully implement the cold-water narrative.



Through a series of document reviews and guided discussions, provide scientific peer review and input to CWR study.

- 1. Identify additional data sets and analyses
- 2. Identify / fill information gaps
- 3. Identify/review assumptions and limitations
- 4. Address question of refuge sufficiency
- 5. Review conclusions and conservation priorities



Name	Affiliation
Matthew Keefer	Department of Fish and Wildlife Sciences, University of Idaho
Thomas Friesen	Oregon Department of Fish and Wildlife
Stanley Gregory	Department of Fisheries and Wildlife, Oregon State University
Krista Jones	U.S. Geological Survey
Anne Mullan	NOAA- National Marine Fisheries Service
Brook Silver	U.S. Fish and Wildlife Service
Joseph Ebersol	U.S. Environmental Protection Agency
Marcía Snyder	U.S. Environmental Protection Agency
Julia Bond	City of Portland, Bureau of Environmental Services
Melissa Brown	City of Portland, Bureau of Environmental Services









ENVIRONMENTAL SERVICES CITY OF PORTLAND working for clean rivers









Water Quality Program

Overview of the Draft Lower Willamette River Cold Water Refuge Narrative Criterion Implementation Study



James McConaghie, PhD | Oregon Department of Environmental Quality

12

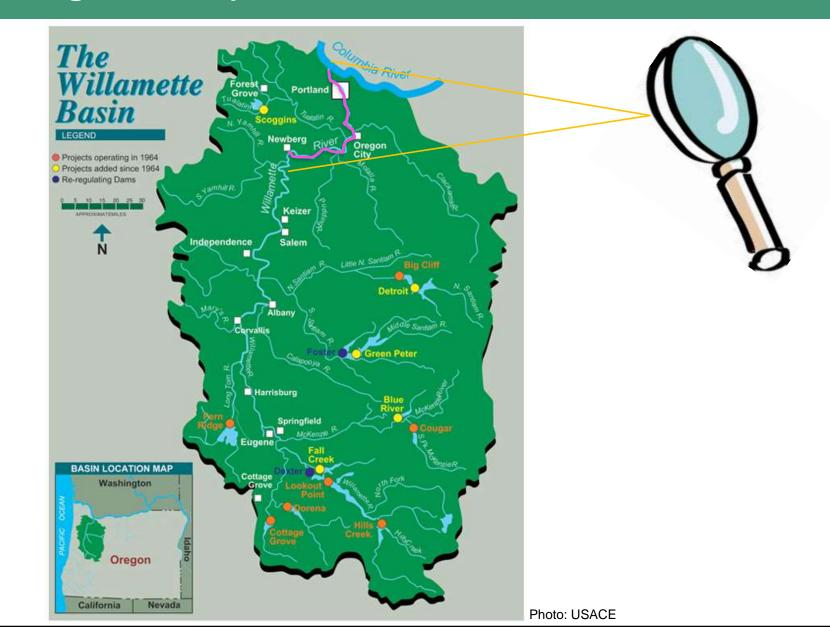
Cold Water Refuge Study Objectives

The purpose of the CWR plan is to adequately interpret Oregon's "cold water refugia" narrative criterion to allow for implementation of the criterion through DEQ's Clean Water Act authorities.

- 1. Gather and synthesize readily available data, information, and professional opinion.
- 2. Characterize current distribution of CWR.
- 3. Characterize current species use of CWR.
- 4. Assess whether the current spatial and temporal extent of CWR present is sufficient to meet the CWR narrative criterion
- 5. If the CWR criterion is not being met, characterize the extent of additional CWR needed.
- 6. Identify and prioritize actions to protect, enhance, or restore CWR.
- 7. Identify scientific uncertainties and additional research needs to implement the CWR narrative.




Cold Water Refuge Study Area





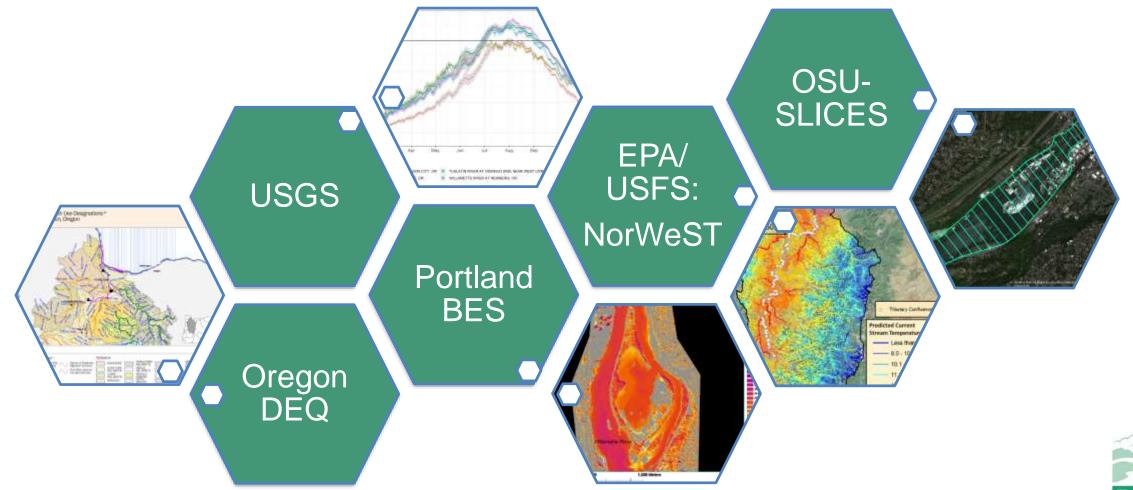
Cold Water Refuge Study Objectives

1. Gather and synthesize readily available data, information, and professional opinion.



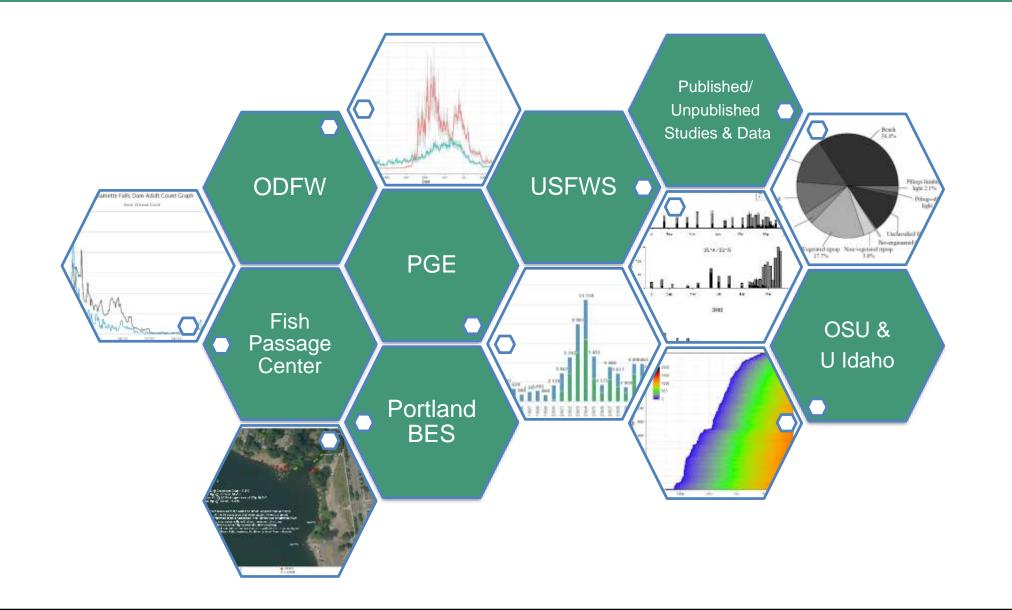


Temperature and Flow Data Sources



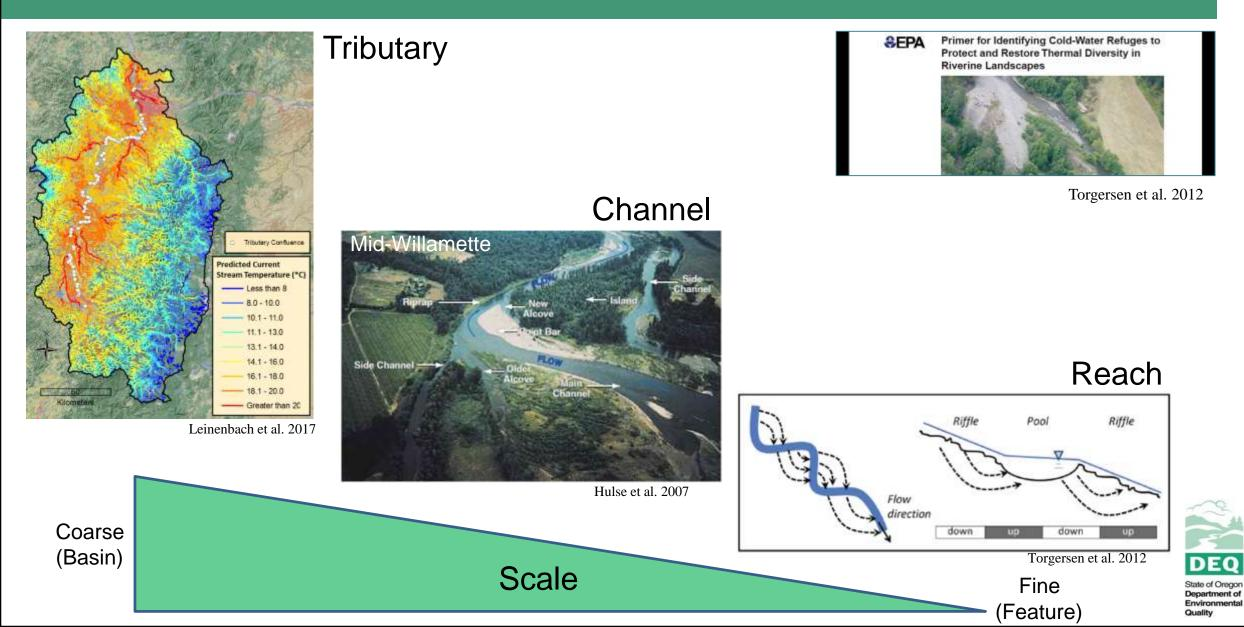
DEQ State of Oregon Department of Environmental Quality 16

Fish Passage and Occurrence Data Sources





CWR Identification Framework



18

Operative Cold Water Refuge Definition:

Thermal	 ≥ 2°C reduction from mainstem <i>High Quality:</i> absolute ≤ 18°C
Spatial	 Features within the floodplain at multi-scale: 1. Tributaries, 1cfs 2. channel units 3. microhabitat patches
Temporal	 Current conditions (2007-2017) Available during June - September



Cold Water Refuge Study Objectives

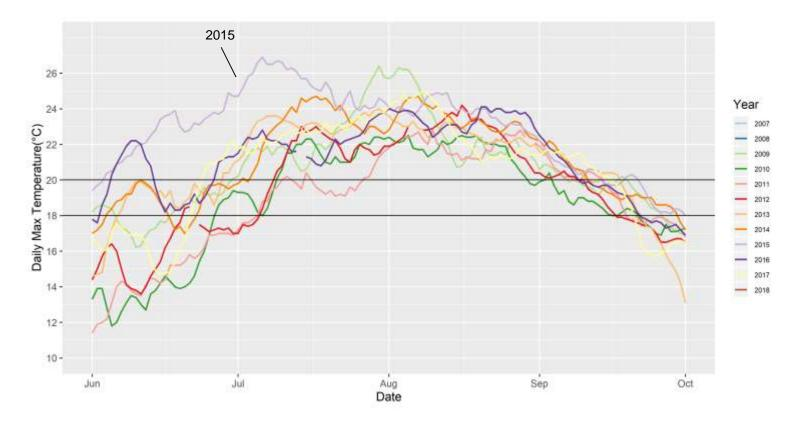
2. Characterize current distribution of CWR.



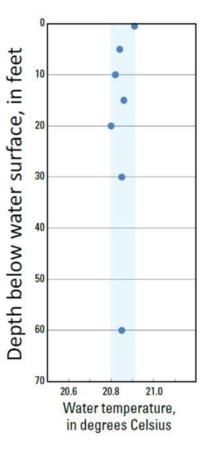


Willamette R. main stem temperature variability

Temporal

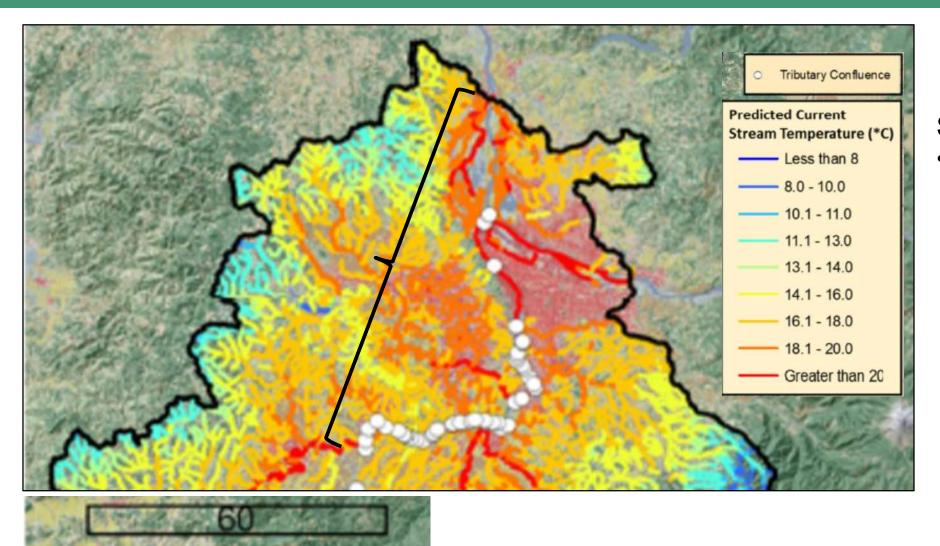








Tributary Screening : NorWeST Model



SSN temperature model:

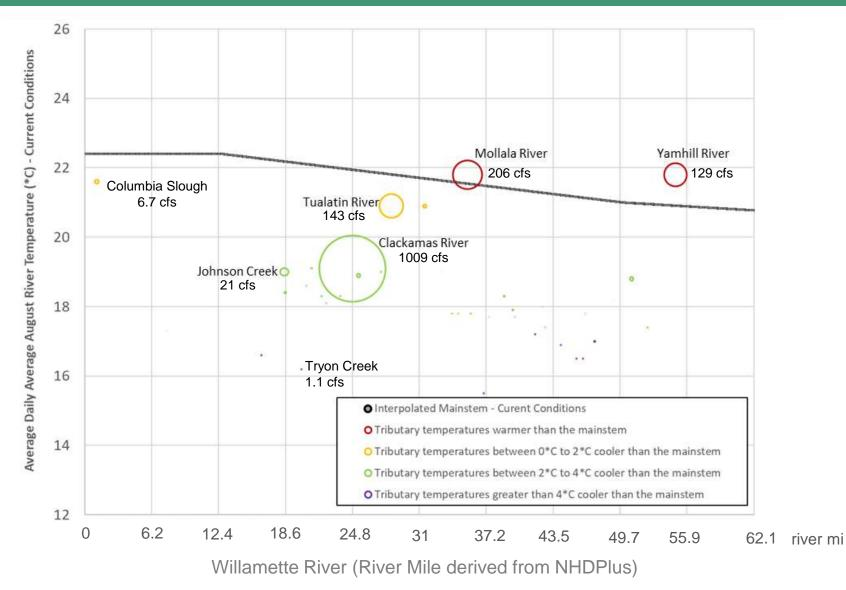
- Average August
 - water temperature
 - stream flow



Peter Leinenbach, U.S. EPA

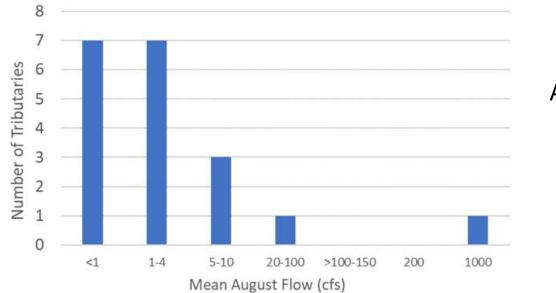
NorWeST Home: https://www.fs.fed.us/rm/boise/AWAE/projects/NorWeST.html

NorWeST: Cold Tributary Candidates





Flow distribution of candidate CWR tributaries



Adult Refuge Screening Criteria: $\Delta T > 2^{\circ}C$ cooler Flow > 1 cfs



Abernethy Creek 6.1 cfs



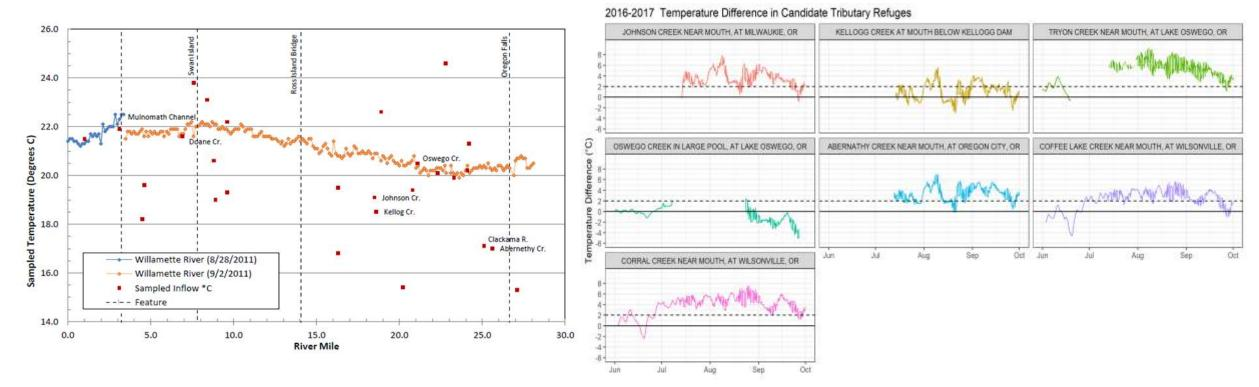
Photo: Google Inc.

Photo: USGS

Confirmation - Tributary & Inflow Field Surveys

Portland BES – continuous & synoptic

USGS – Continuous monitoring



DEQ State of Oregon Department of Environmental Quality 25

*Data usually collected June - September

Off-Channel and Reach CWR Surveys

Oregon State University, 2011 – 2016



1KM slices, shown in dark brown, are numbered from the confluence of the Willamette and Columbia Rivers (KM Slice 0) to the confluence of the Coast and Middle Forks of the Willamette (KM Slice 229).

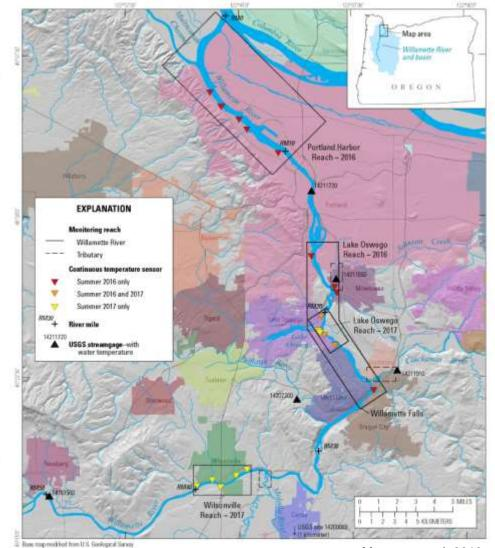
Each 1KM slice contains ten 100m slices which are shown in lighter brown. The numbers that identify each 100m slice begin with their 1KM slice number.

Slice 15501 (100m) Slice 15505 (100m) Slice 15510 (100m)

Hulse et al. 2010

Octable advantages dates, 35 meter manufacture

UTM June 10N, NAD 1985



USGS, 2016 & 2017

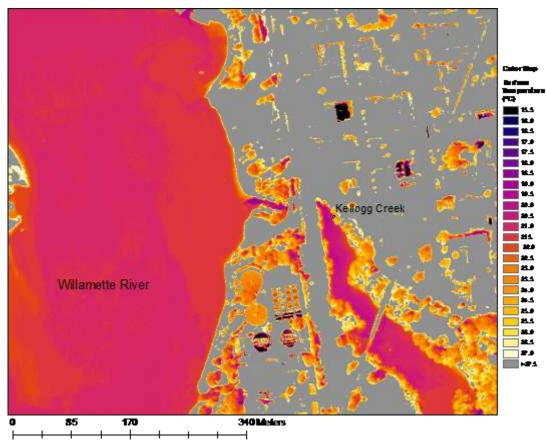


Mangano et al. 2018



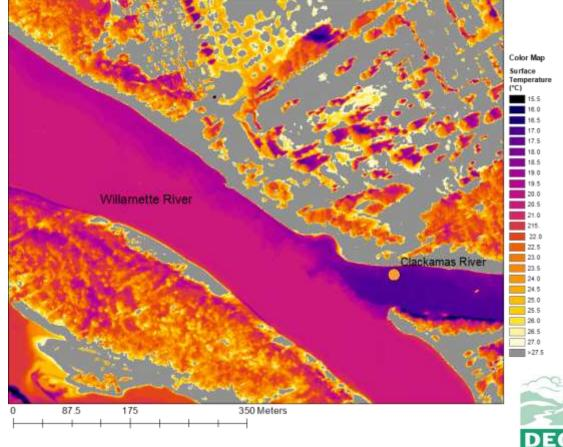
FLIR Tributary Surface Plume Visualization

Kellogg Creek 2.7 cfs (NorWeST)



* Data limited to areas downstream of Willamette Falls

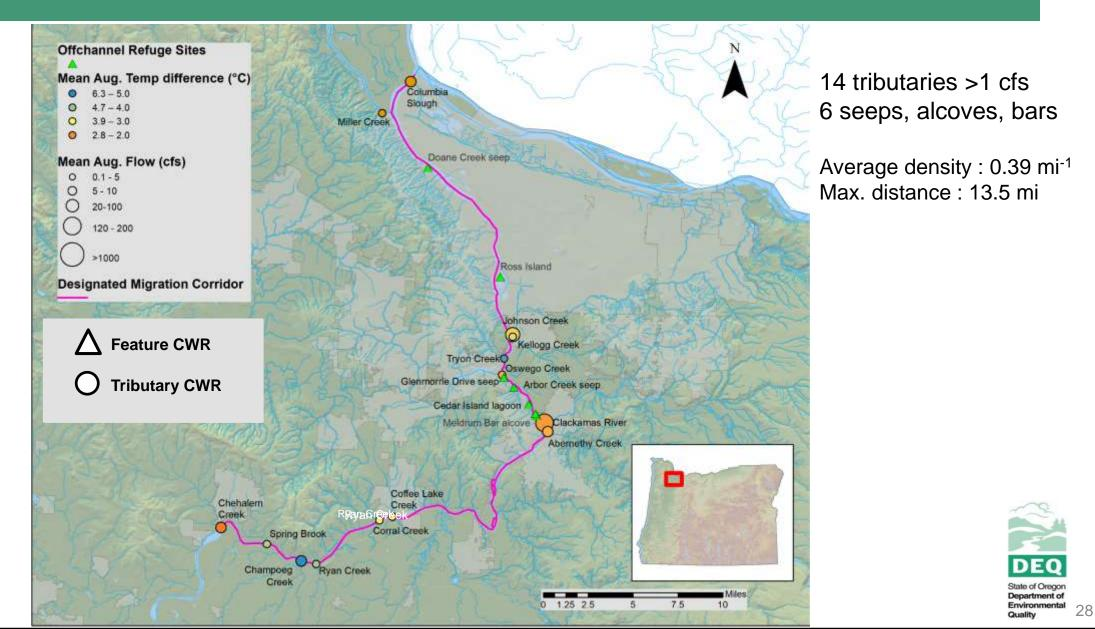
Clackamas River 1009 cfs (NorWeST)



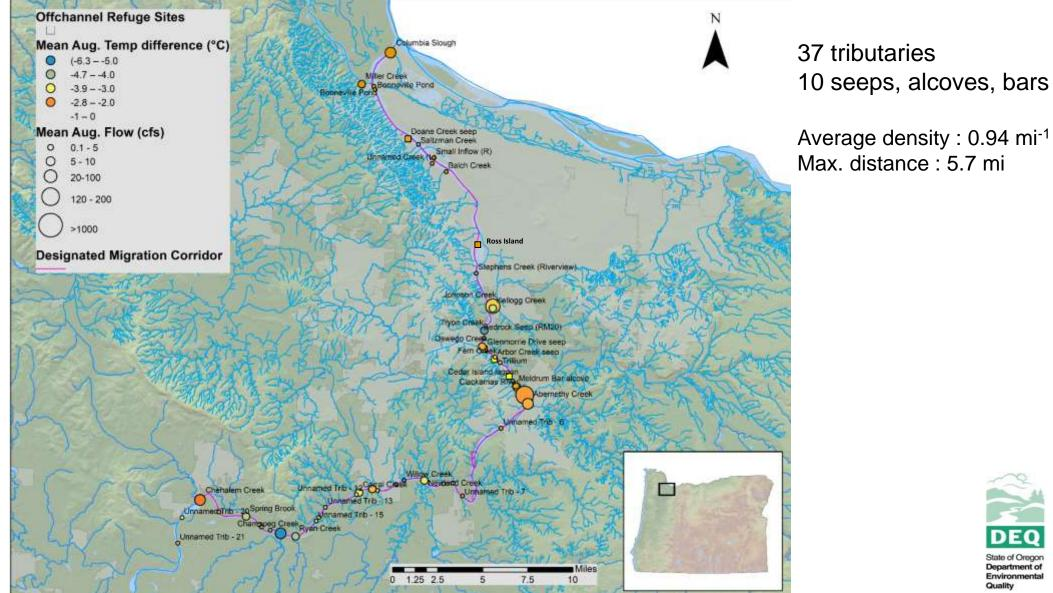
Source: City of Portland BES, 2011

DEQ State of Oregon Department of Environmental Quality 27

Existing CWR for adult migration




All CWR sites for juveniles and adults






Cold Water Refuge Study Objectives

- 3. Characterize the current species use of CWR.
 - UWR spring Chinook
 - LCR spring/fall Chinook
 - UWR winter steelhead
 - LCR winter steelhead







Biological Assumptions:

- Analysis limited to ESUs identified in RPA
- Focus on up-migrating adults
- Defined by migration-date ranges
- CWR for these cold water fish also benefits non-listed native species



Evaluating Cold Water Refuge Need and Use

- 1. Migration timing and abundance
- 2. Thermal exposure
- 3. Observation or evidence of CWR habitat use



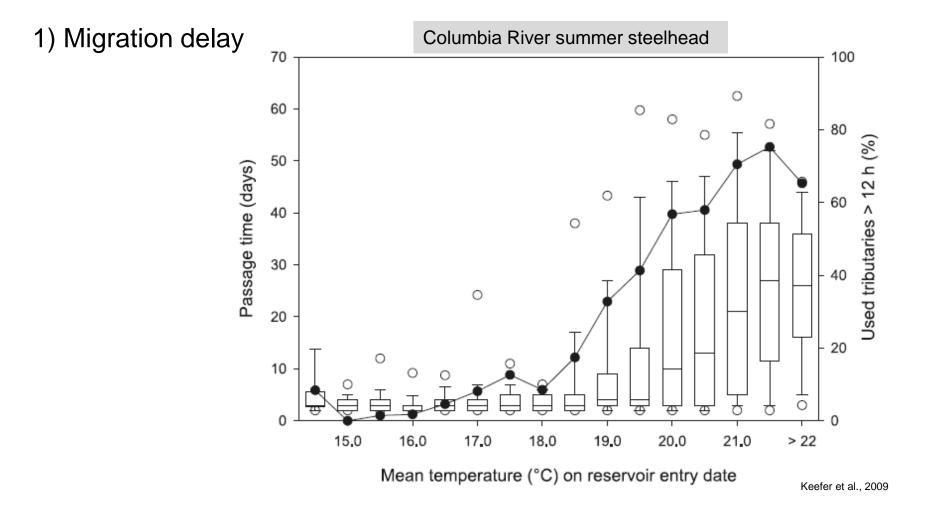
Thermoregulation in anadromous fish

- 1. Salmon and steelhead are cold-blooded
- 2. "Thermoregulate" to find temperatures in environment to match metabolic needs
- 3. Not enough "power" if too cold
- 4. Respiratory stress if too hot
- 5. Timing and movement across the landscape to adapt to temperatures



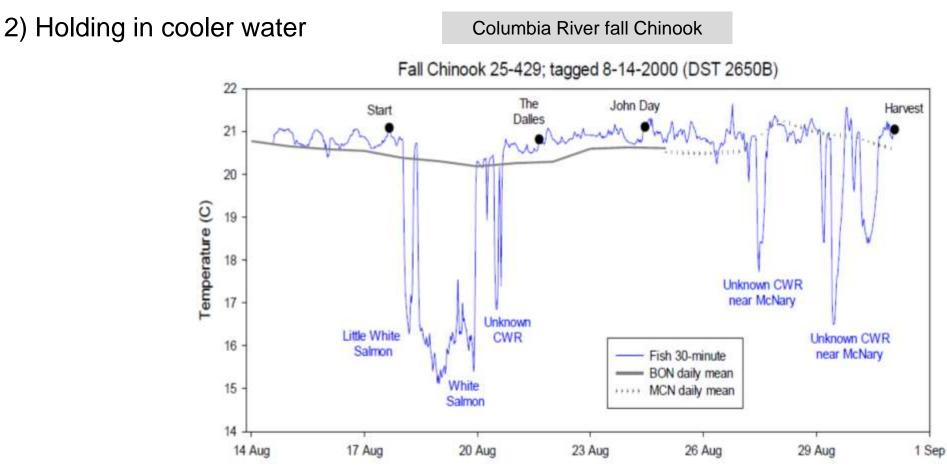
Looking for evidence of CWR use

What does CWR use look like?



Looking for evidence of CWR use

What does CWR use look like?



Keefer and Caudill, 2017

Looking for evidence of CWR use

What does CWR use look like?

3) Congregation in refuges



Columbia River – Drano Lake

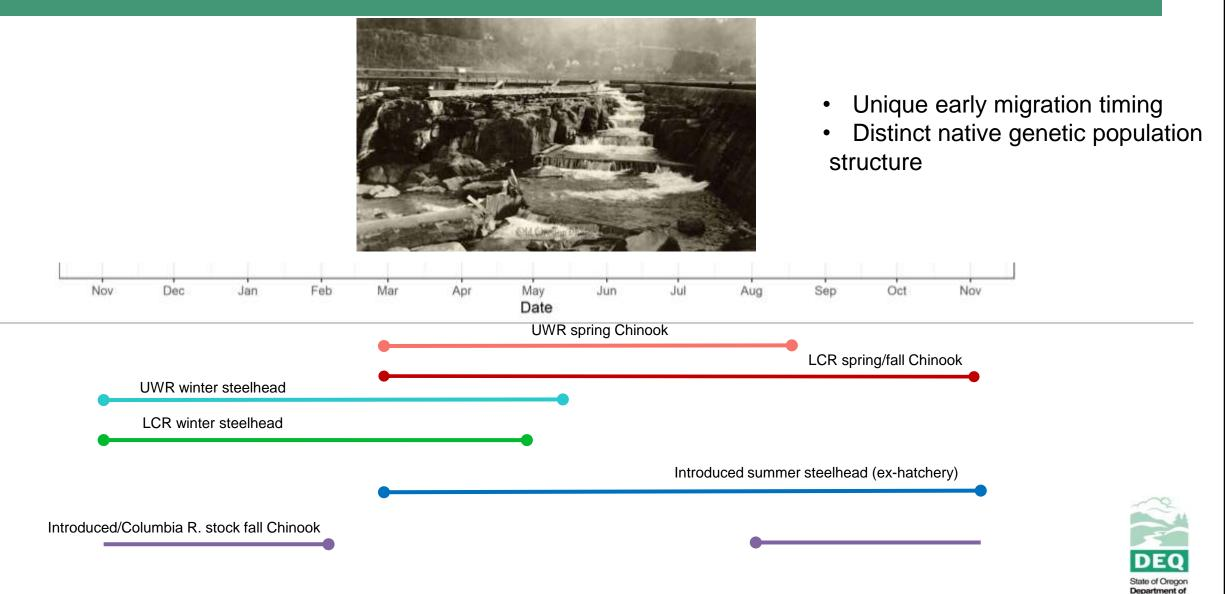
Evaluating Cold Water Refuge Need and Use

1. Migration timing and abundance

- 2. Thermal exposure
- 3. Observation or evidence of CWR habitat use



ESU Migration Timing at Willamette Falls



Environmental 38

Quality

Historical Migration Barrier

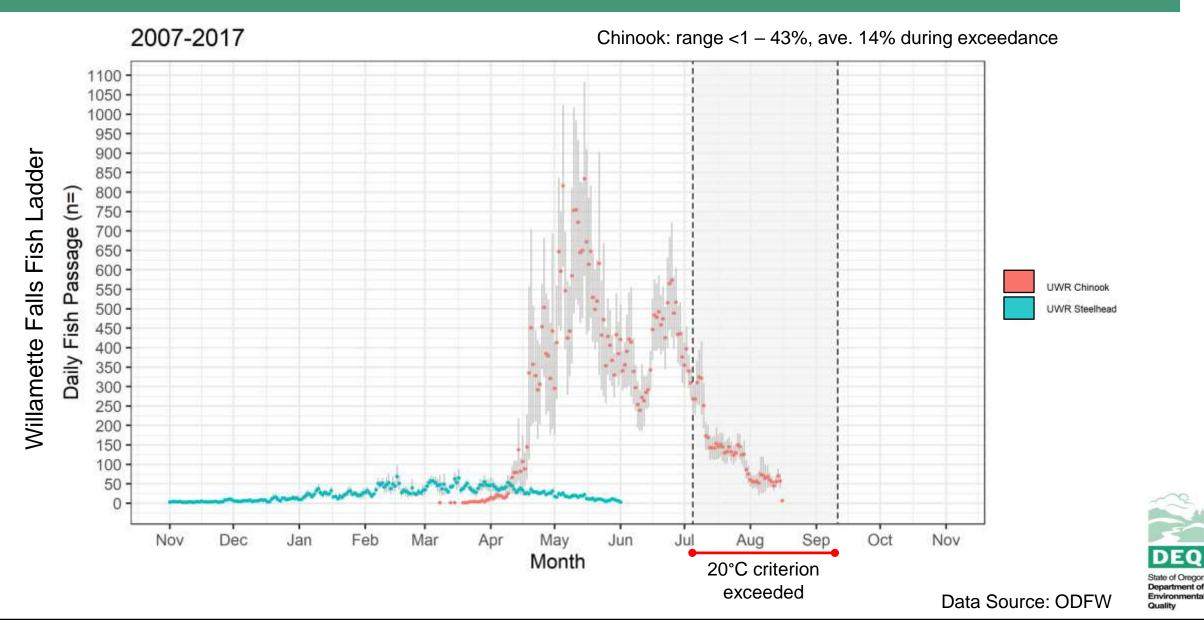
Natural selection for a Willamette Falls without a fish ladder.





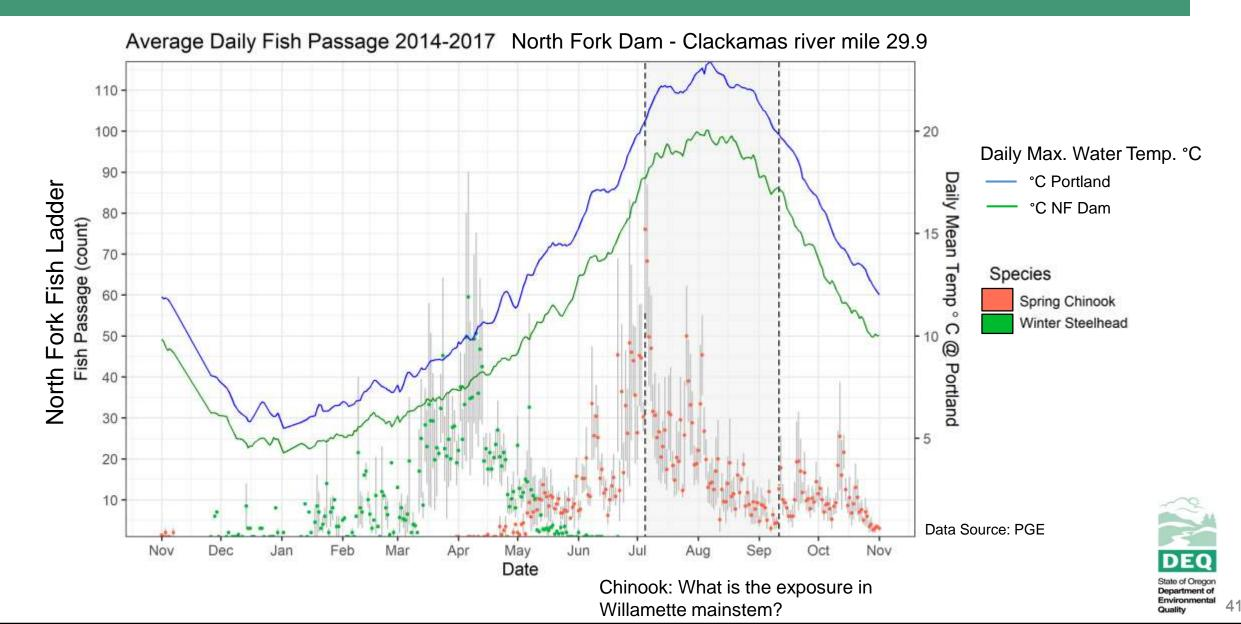


Long term UWR salmon & steelhead migration pattern

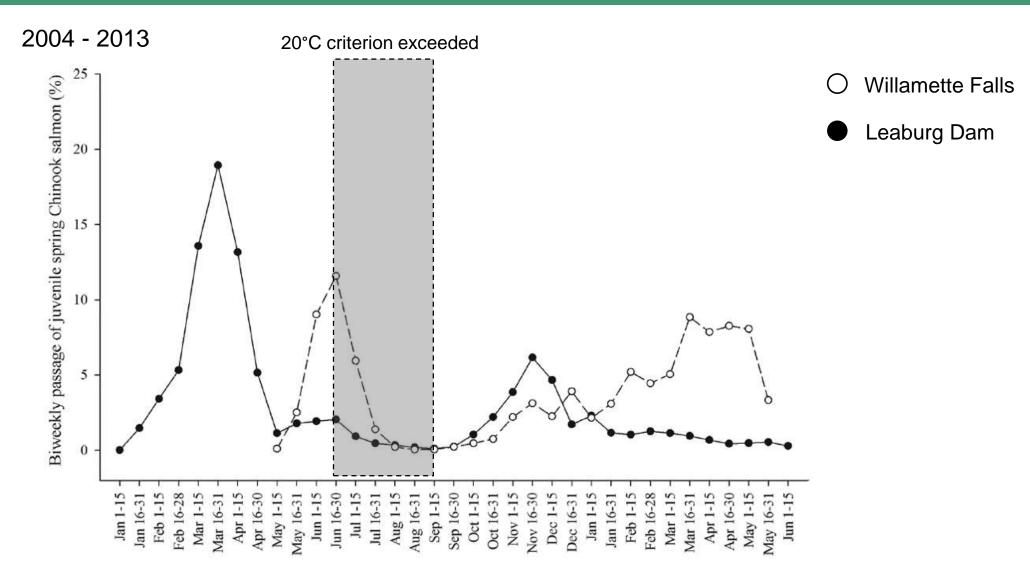


Environmental 40

Long term LCR Chinook & steelhead pattern



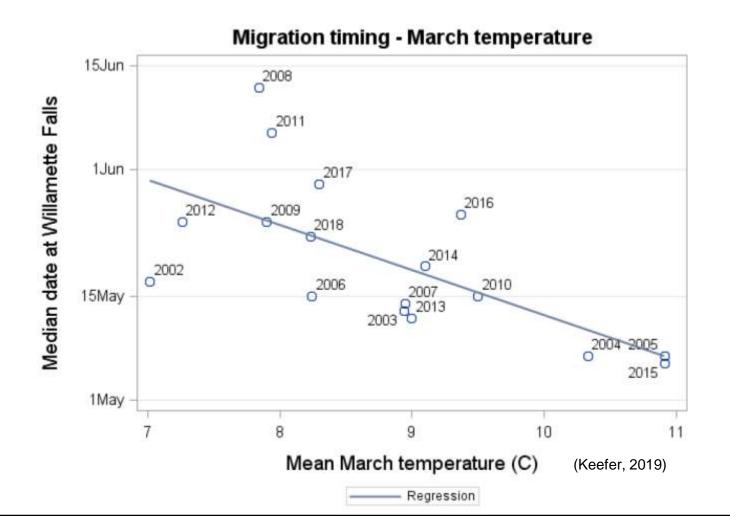
Juvenile Migration Timing- UWR Chinook





Migration Timing and Temperature

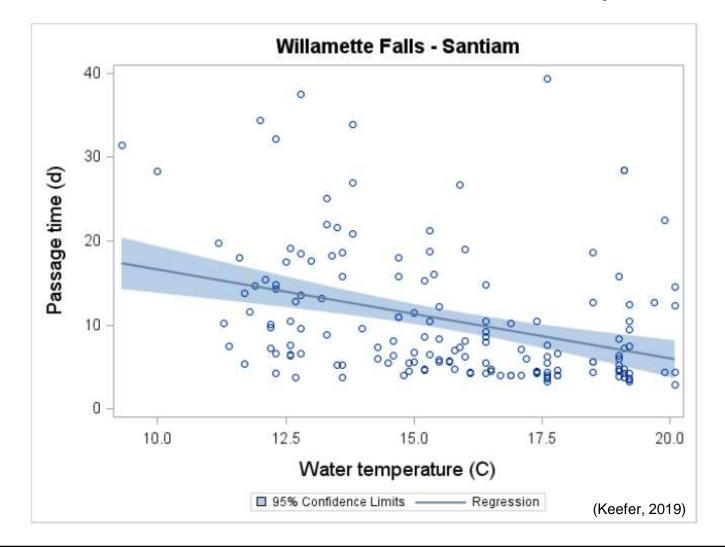
UWR Chinook migrate earlier with warmer temperatures.





Corridor Residence Time and Temperature

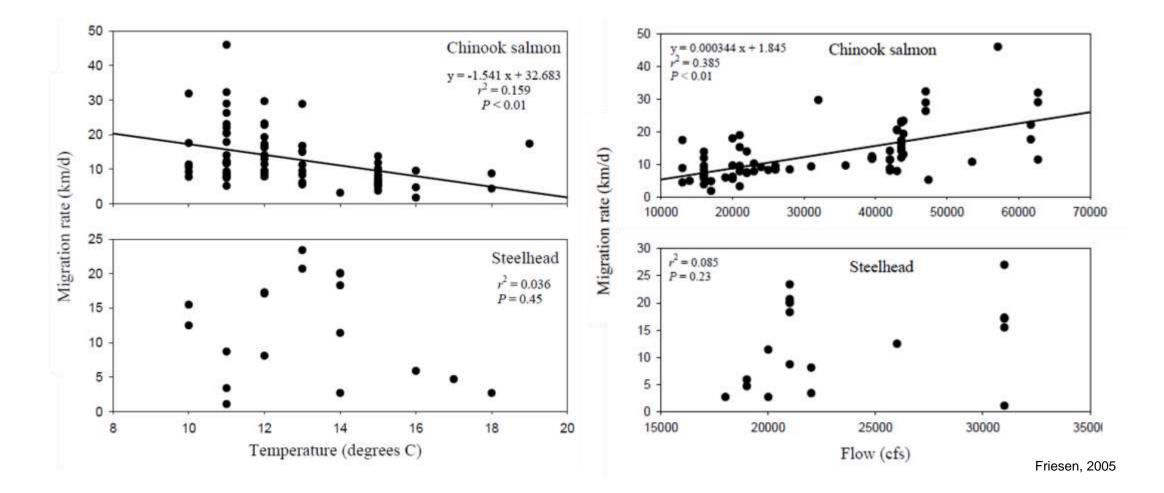
UWR Chinook residence time decreases with warmer temperatures.





Juvenile Migration Rates and Temperature

Juvenile Chinook migration rates increase with flow and decrease with temperature.



Evaluating Cold Water Refuge Need and Use

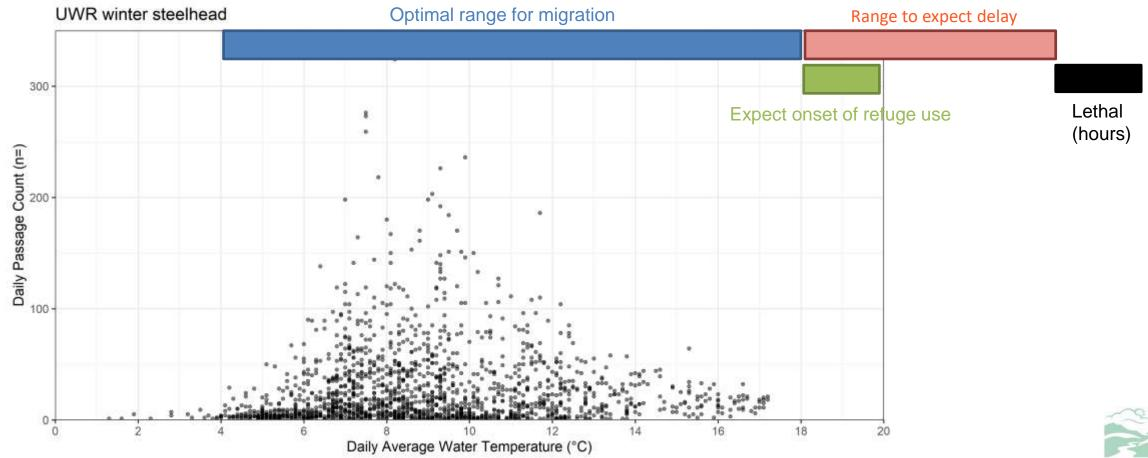
- 1. Migration timing and abundance
- 2. Thermal exposure
- 3. Observation or evidence of CWR habitat use

"For each species, quantify overall thermal exposure to temperatures above biological thresholds under different temperature conditions (e.g., hot, cold, median summers), if possible." - NMFS



Steelhead temperature exposure and cues

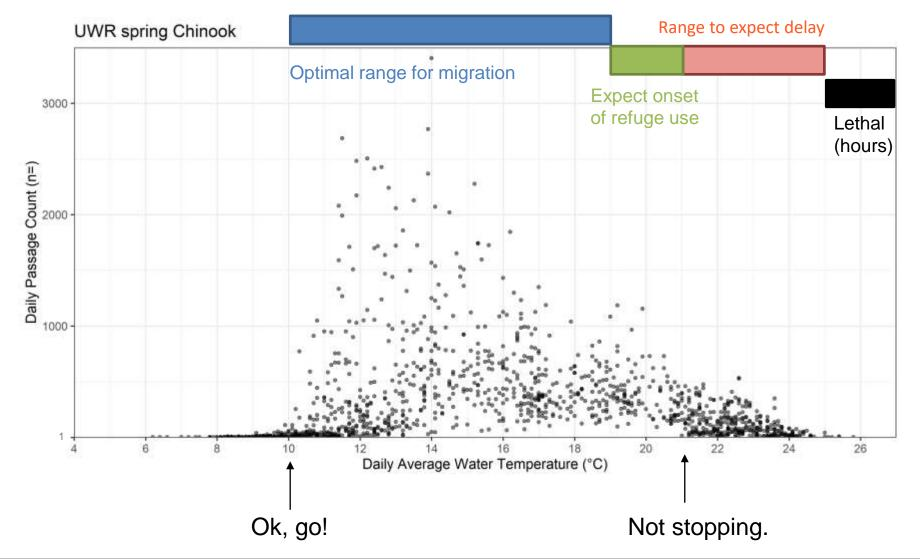
WFA Passage Counts 2007-2017



DEQ DEQ State of Oregon Department of Environmental Quality

Chinook temperature exposure and cues

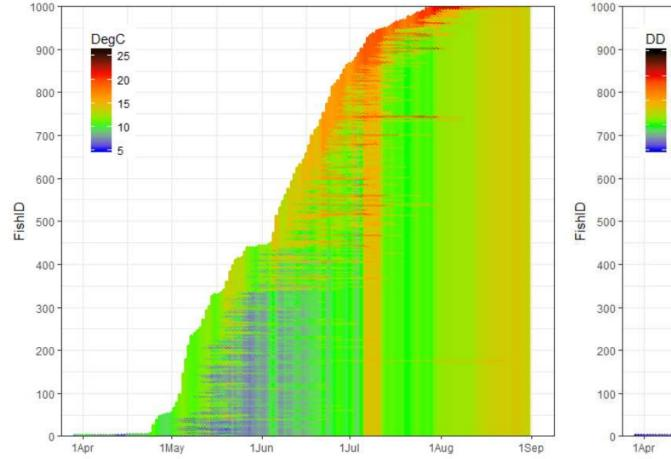
WFA Passage Counts 2007-2017



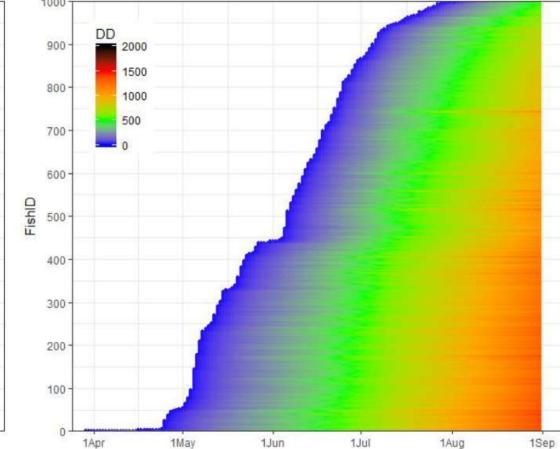


Modeled Run Timing & Thermal Exposure

UWR spring Chinook - Willamette Falls to N. Santiam River



Temperature experienced

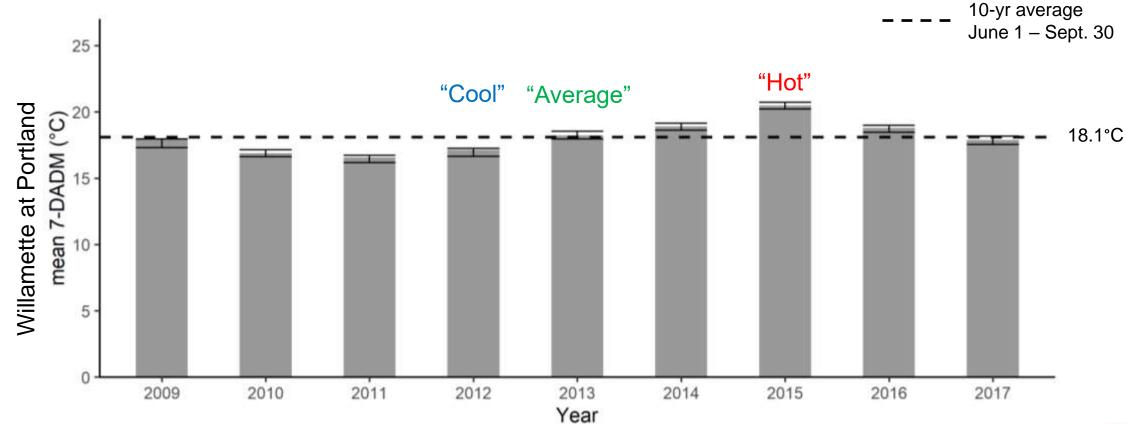


Degree-days accumulated

(Keefer et al., 2019)

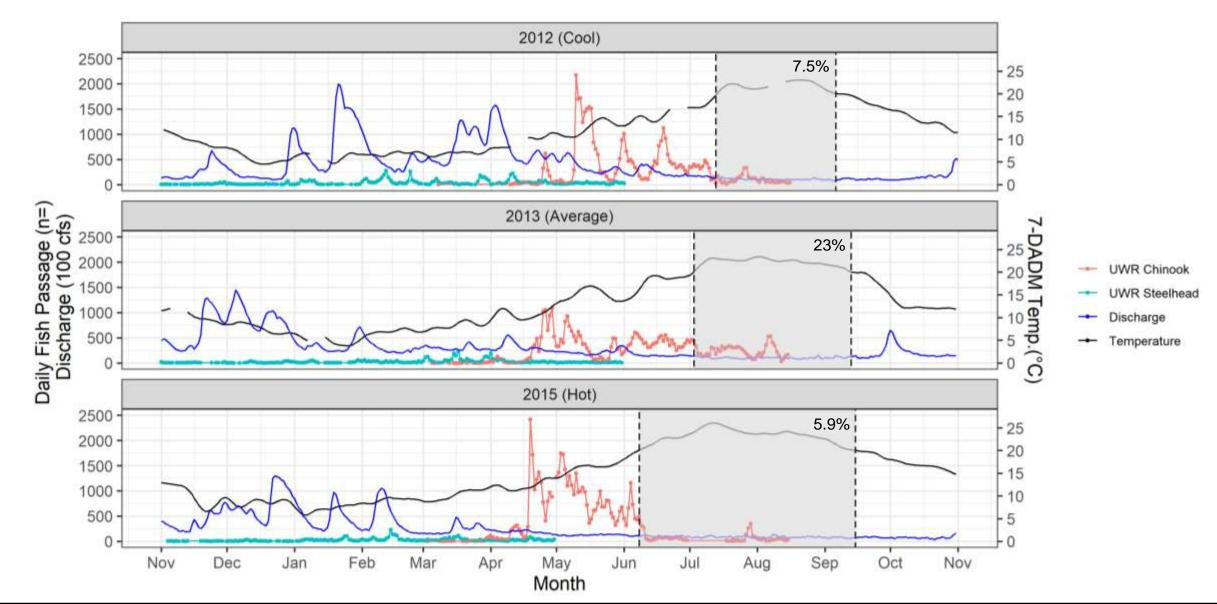


Reference Year Approach

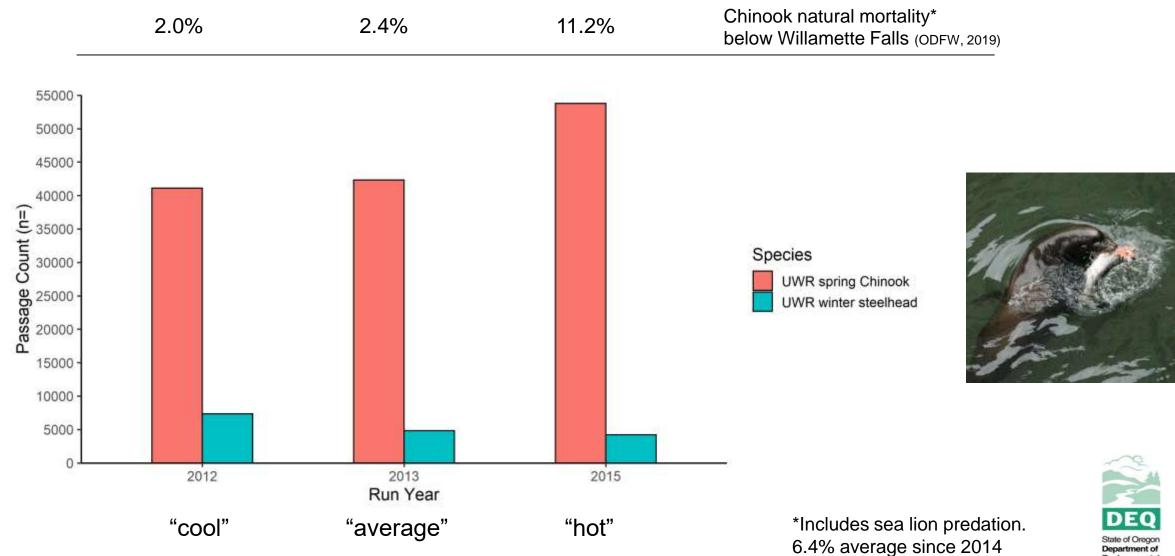




Reference Year Approach



Reference Year Run Sizes and Mortality

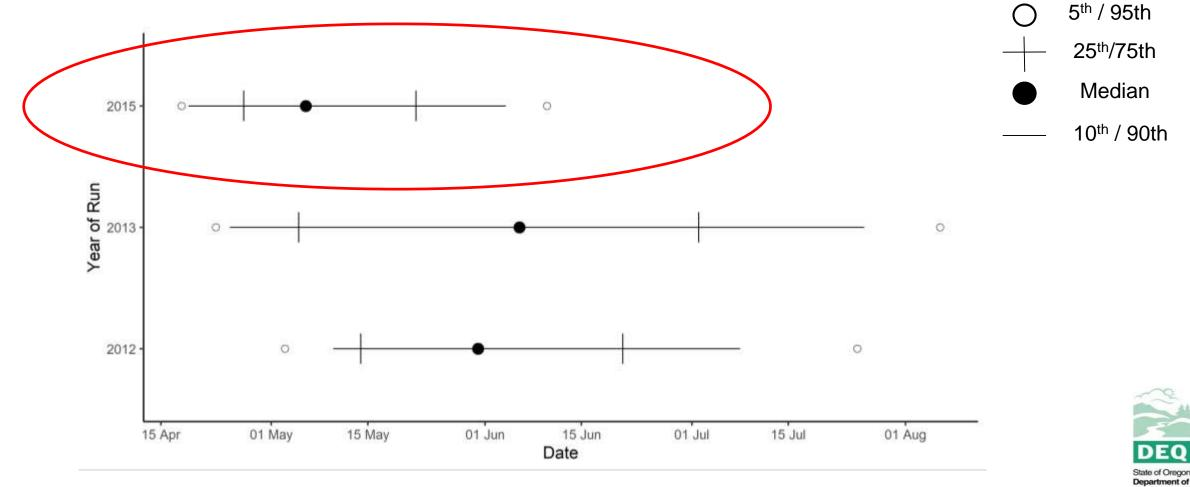


Department of Environmental Quality

52

Interannual Migration Timing Variability

UWR Chinook

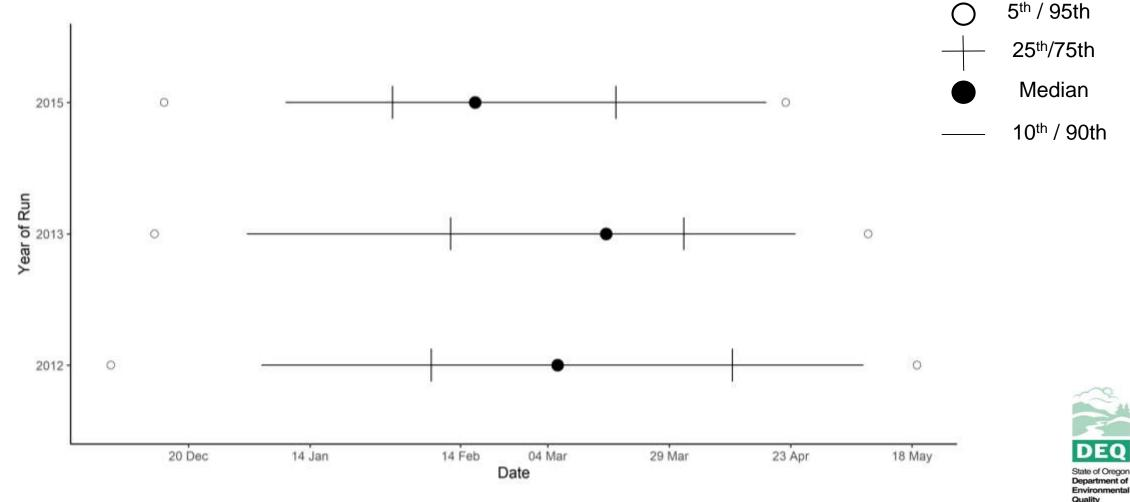


Environmental 53

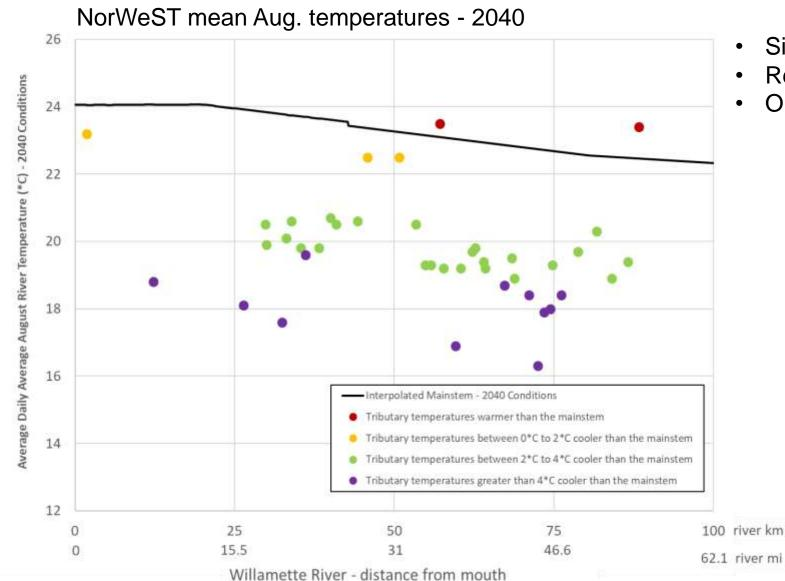
Quality

Interannual Migration Timing Variability

UWR Steelhead



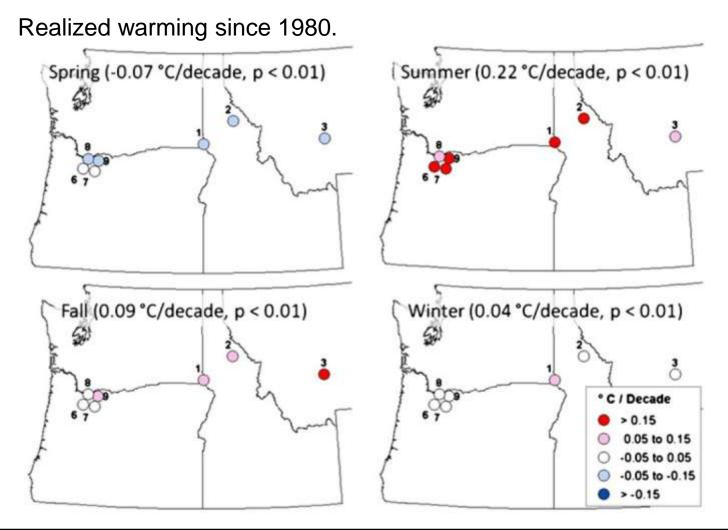
Temperature Exposure Under Climate Change



- Similar number of CWR
- Reduced Quality
- Only 5 CWR site for adults < 18°C



Temperature increases may be moderated outside of summer.



DEQ State of Oregon Department of Environmental Quelity

Evaluating Cold Water Refuge Need and Use

- 1. Migration timing and abundance
- 2. Thermal exposure
- 3. Observation or evidence of CWR habitat use





Tag and Observational Surveys

Data Limitations:

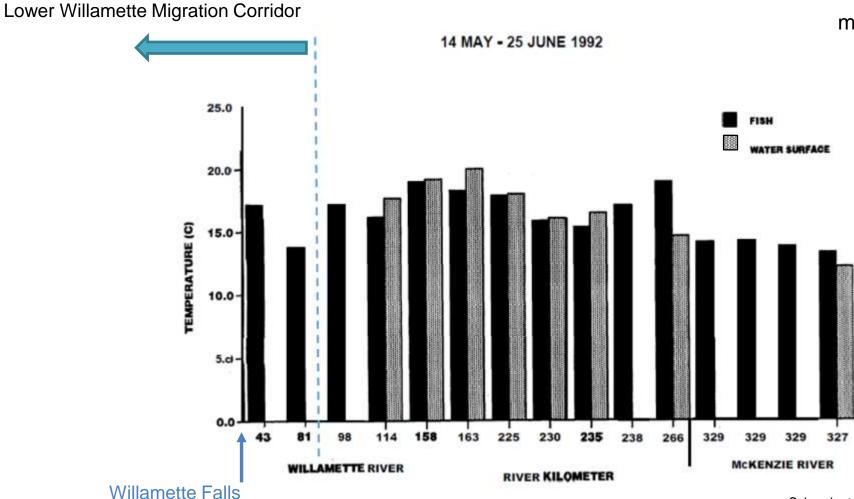
- Most tag studies begin collection at Willamette Falls
- Few studies and surveys downstream of Willamette Falls
- Sampling protocols limit collection from waters >18°C



Thermistor Tag Studies

UWR Chinook salmon

* "Mid Run" and "Late run" fish kept migrating in temps over 20°C.

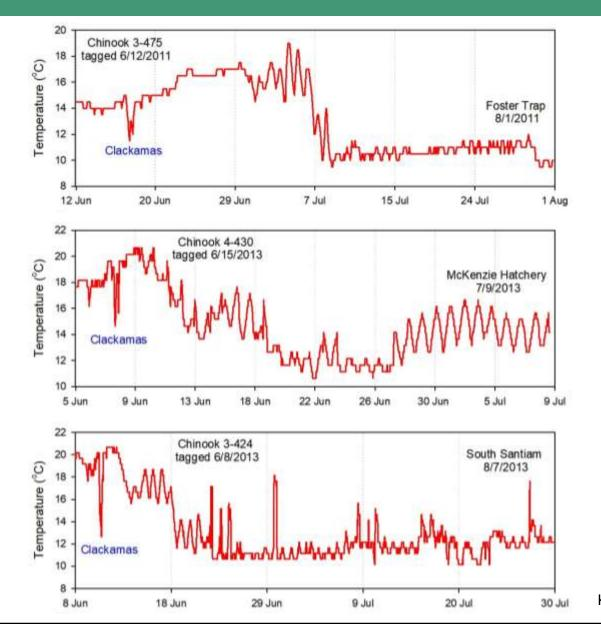




Schreck et al, 1994

59

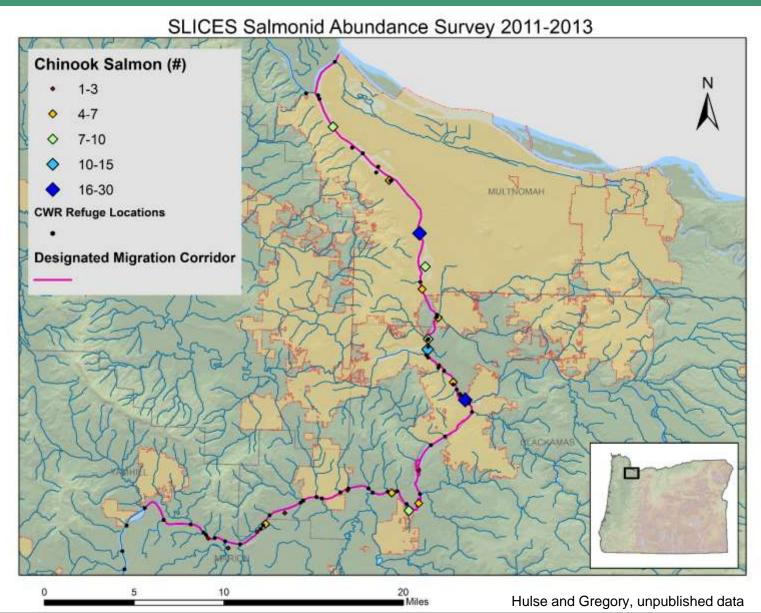
Thermistor Tag Studies



- ~7% of recovered loggers showed use of Clackamas R.
- Most fish did not fall back.



Fish Congregation in Main Stem Habitat

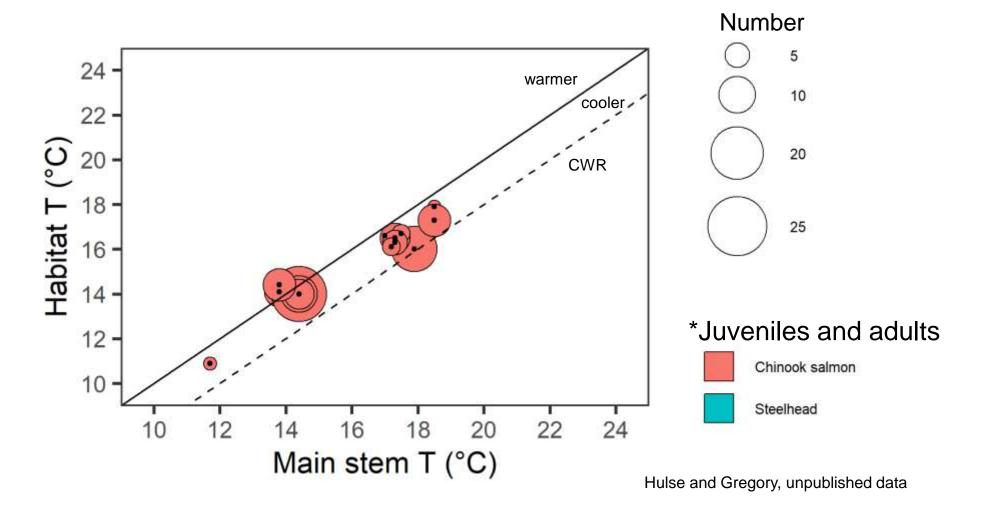


Adults & juveniles



Fish Habitat and CWR Use

SLICES surveys 2011-2013



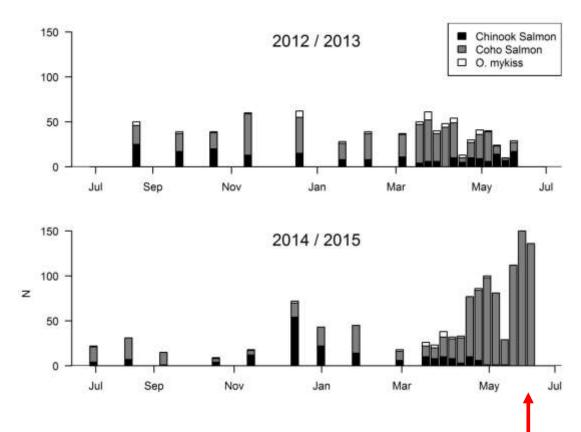
DEQ State of Oregon Department of Environmental Quality

BES synoptic survey June 23, 2015



Tryon Creek restoration monitoring, USFWS

Adults and juveniles



100 200 Feet

Live Adult

Portland BES, 2015

Cold Water Refuge Study Objectives

4. Assess whether the current spatial and temporal extent of CWR present is sufficient to meet the CWR narrative criterion

5. If DEQ concludes that the CWR criterion is not being met, characterize, to the maximum extent possible, the extent of additional CWR needed to attain the criterion



Is there enough CWR for migration in temperatures up to 20C?

Qualified yes -

- Steelhead not exposed to warm temperatures
- Chinook don't appear to use many CWR in temps ≤20°C.



Is there enough CWR for migration in temps >20°C due to naturally warmer conditions or from anthropogenic warming?

- Not enough information about use to conclude sufficiency or insufficiency.
- Therefore, protect what is currently available and evaluate level of use and benefits under warmer conditions.



Cold Water Refuge Criterion Attainment

	Population	When mainstem <20°C	When main stem >20°C
Below Willamette Falls (RM 0 –26.7)	UWR Chinook	Attained	Insufficient data
	UWR steelhead	Attained	N/A
	LCR Chinook	Insufficient data	Insufficient data
	LCR steelhead	Attained	N/A

Above Willamette Falls	UWR Chinook	Attained	Insufficient data
(RM 26.7–50.8)	UWR steelhead	Attained	Insufficient data



Cold Water Refuge Study Objectives

6. Identify and prioritize actions to protect, enhance, or restore CWR.



Maintain existing cold water refuge habitat for adults and juveniles of all species.

- The existing CWR and thermal heterogeneity of all sizes should be maintained and protected in order to support potential use.
- Knowledge gaps about use and benefit should be addressed before recommending large investments to add new cold water refuge areas.



Prioritize maintaining access and cool temperatures in the Clackamas River – Meldrum Bar area

- Largest CWR area by volume at a key junction within the lower Willamette migration corridor.
- Multiple habitat functions fish staging to ascend Willamette Falls.
- Also important for LCR Chinook and LCR steelhead populations that spawn and rear in the Clackamas River basin.



Cold Water Refuge Study Objectives

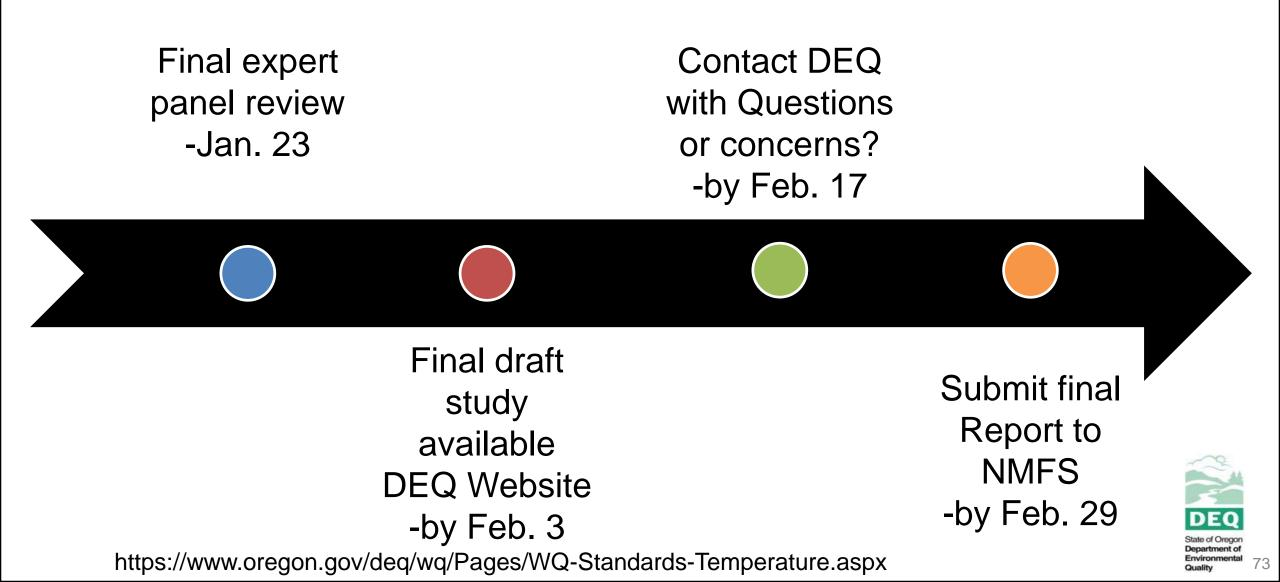
7. Identify scientific uncertainties and any additional research needed to fully implement the cold water narrative.



Knowledge Gaps

- Uncertainty in level refuge use when temperatures are over the criterion.
- Few tag studies downstream of Willamette Falls
- Data limited for:
 - Juveniles of all species
 - Steelhead Kelts
 - LCR Chinook timing & abundance entering Clackamas R.






What does this study mean for DMAs?

Andrea Matzke Lower Willamette Basin Coordinator



2006 Willamette Basin Temperature TMDL

Directed Designated Management Agencies located along the lower 50 miles of the mainstem Willamette River to develop strategies to identify and protect CWR in their TMDL Implementation Plans.





NPDES Thermal Plume Requirements

OAR 340-041-0053(d)

Thermal plume limitations apply to discharges that will impact CWRs. This report can inform permits issued for thermal discharges within the migration corridor.





DMAs along mainstem

- 1. Clackamas Co./WES/River Grove/Happy Valley
- 2. Multnomah Co.
- 3. Marion Co.
- 4. OR Parks and Recreation Dept.
- 5. Port of Portland
- 6. Portland
- 7. Milwaukie
- 8. Lake Oswego

- 9. Oak Lodge Water Services District
- 10. West Linn
- 11. Gladstone
- 12. Oregon City
- 13. Canby
- 14. Wilsonville
- 15. Newberg
- 16. Metro
- 17. ODA



Draft TMDL five-year report

- DMAs have been identifying and protecting CWR since 2006 and will continue to implement protection strategies over time
- Six of the DMAs implemented approximately twelve projects in support of CWR (not all DMAs were required to report)
 - -e.g. Oaks Bottom Project, contributing \$ for USGS CWR study
- The CWR report will provide additional clarity to DMAs on where these CWR are located

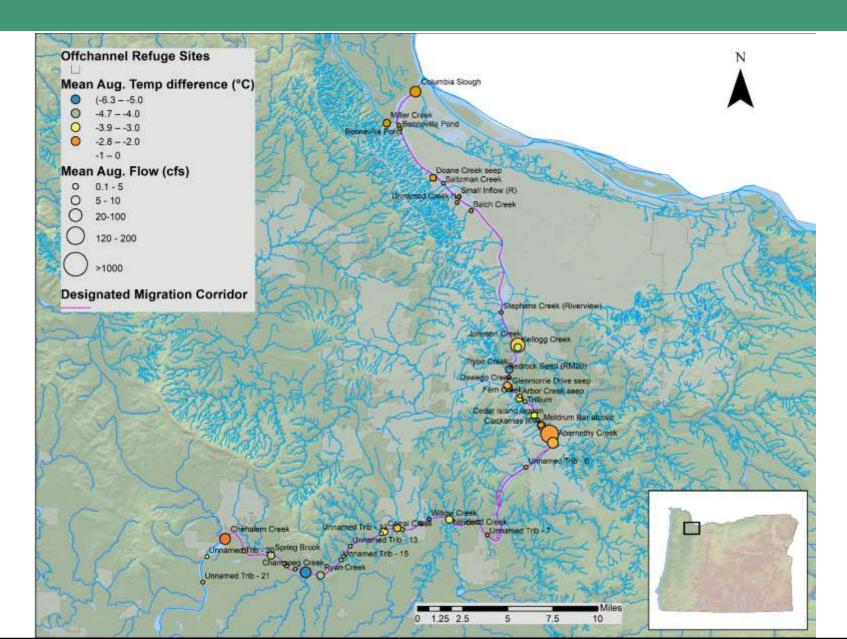


What about other DMAs not along the mainstem?

DEQ encourages any DMA in the Willamette Basin to take steps to protect other CWRs identified in other waterbodies, as well as implement actions to bring cooler waters downstream to Lower Willamette mainstem CWRs.



Q&A



ifish.net DEQ State of Oregon Department of Environmental Quality 80